H Street / Benning Road Streetcar Initiative







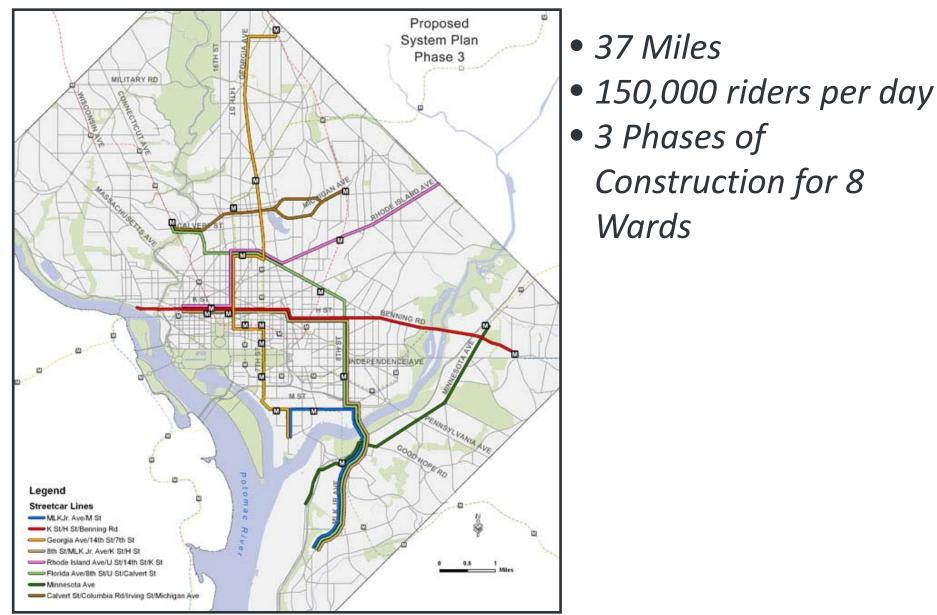
Streetscaping and roadway reconstruction on H Street and Benning Roads, NE from 3rd Street NE to Oklahoma Avenue, NE are currently under construction.

- DDOT installed streetcar tracks,
- OCS pole foundations and some conduit

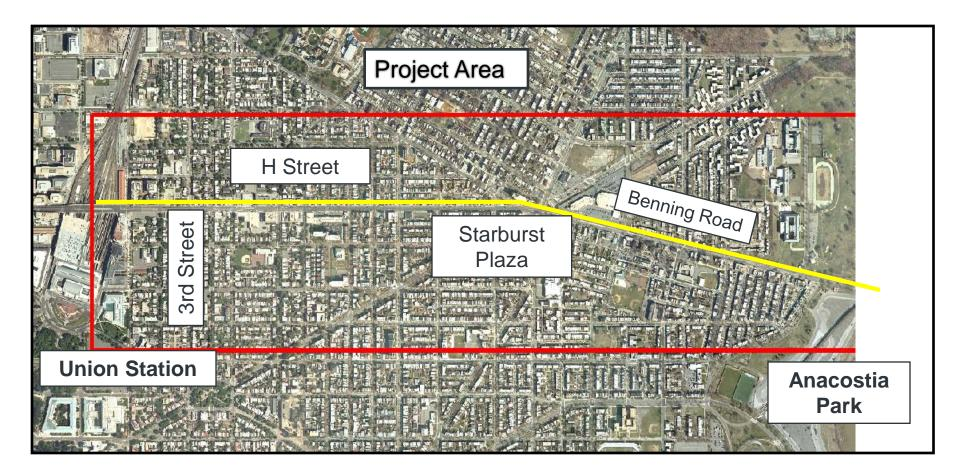
The purpose of the project is to develop a *design for a fully* operable H Street and Benning Road Streetcar line.

District of Columbia Streetcar System Plan



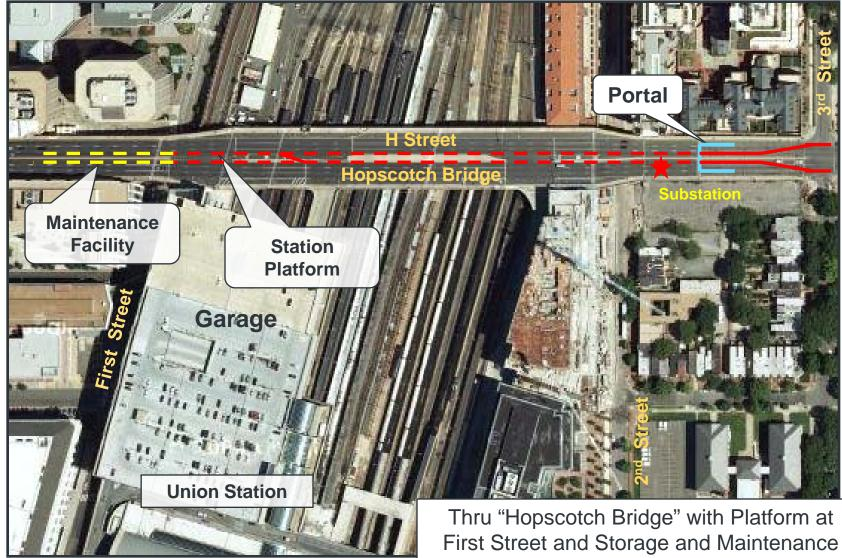






Route West of 3rd Street Portal with Station at First Street







st Street and Storage and Maintenand Under Bridge west of First Street

Route West of 3rd Street Portal at H Street Overpass

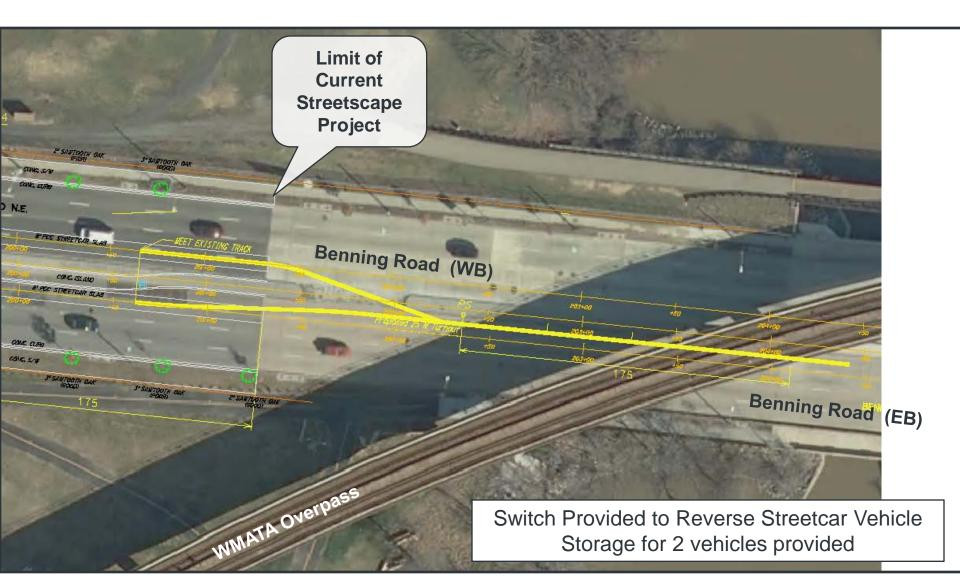






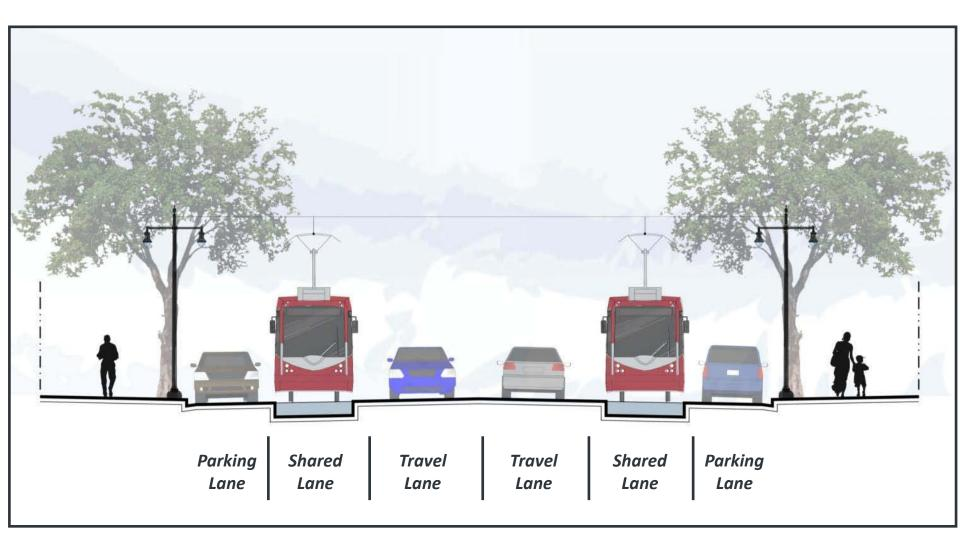




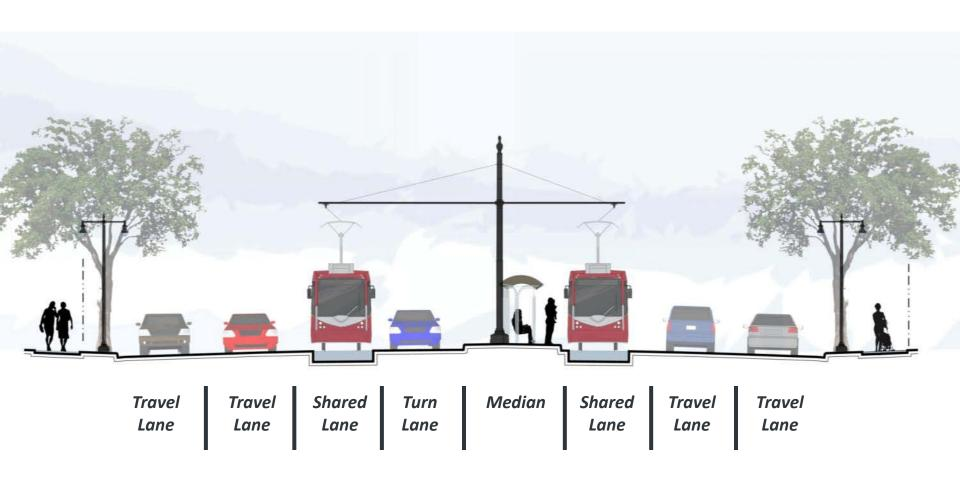


H Street – Benning Road Streetcar Typical Sections – H Street











Overall Project Length = 2.2 miles 3 Substations with PEPCO feed to supply power to the Streetcar System

Locations:

- East end near 26th Street and Benning Road
- Wylie Street (between 12th & 13th)
- H Street, between 2nd and 3rd Streets (under bridge)





Power Substation 26th Street/Benning Road





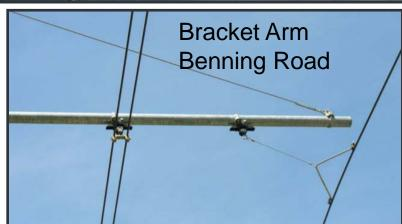
Overhead Contact System Provide Power to Streetcars






Goals

- Minimal material in the air
- Minimal maintenance requirements
- Maximize reliability

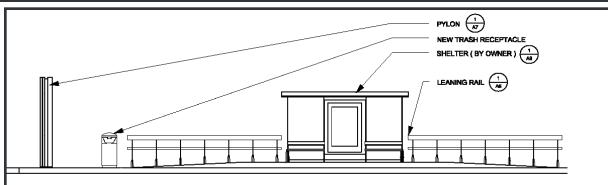




Typical Station Platform

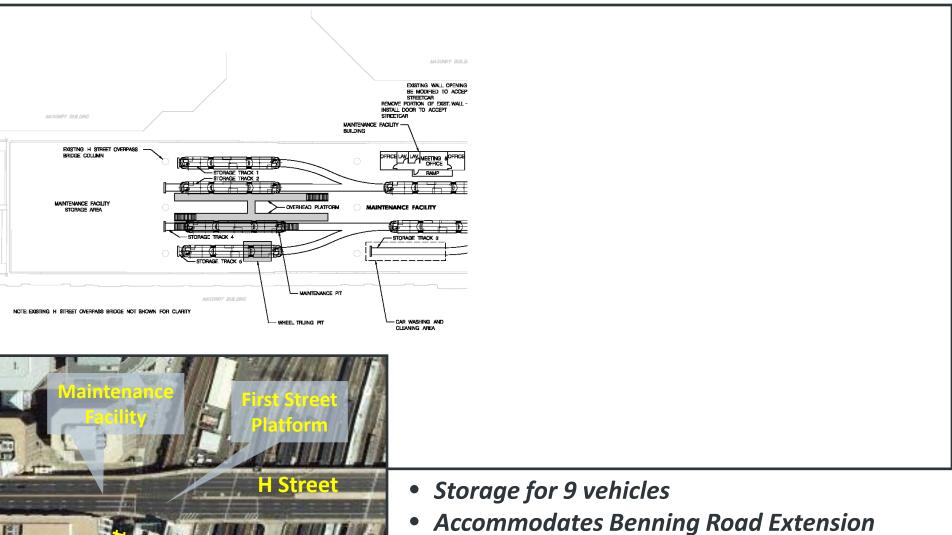






Maintenance and Storage Facility






• Completely enclosed and hidden from public view

Vehicles







Item	Schedule
Preliminary Plans Due	June 2010
Selection of D-B Contractor	Fall, 2010
Start of Construction	Fall, 2010
Construction Complete	Winter 2012
Begin Streetcar Service	Spring 2012

H Street / Benning Road Streetcar Initiative



Questions?